


Environmental Bulletin of Mykonos Airport (JMK)

Reference year 2018

Fraport Greece

May 2019

Fraport Greece B S.A. Page: 1/18




Environmental Bulletin JMK - 2018



Version Control

Version	Revision	Description of Revision	Date
0	0		27/05/2019

Fraport Greece B S.A. Page: 3/18



Environmental Bulletin JMK - 2018



Table of Contents

1.	INTRODUCTION	6
1.1.	Airport Basic Data	6
1.2.	Airport Facilities	7
1.2.1.	Fuel Handlers	7
1.2.2.	Ground Handlers	7
2.	TRAFFIC DATA STATISTICS	7
2.1.	Annual Traffic Data	7
2.2.	High season traffic data	
2.3.	Low season traffic data	8
3.	AIRCRAFT NOISE	9
3.1.	Noise measurements during the reference year	
3.2.	Noise levels calculation based on noise simulation software	10
4.	AIR QUALITY	. 11
4.1.	Air quality measurements during the reference year	11
4.2.	Air pollutants emission and dispersion modelling	12
5.	WASTE MANAGEMENT	. 14
6.	ECOSYSTEM AROUND THE AIRPORT	. 14
6.1.	Flora-Fauna	14
6.2.	Ecologically fragile areas	14
7.	WILDLIFE HAZARD MANAGEMENT	. 15
8.	CULTURAL HERITAGE	. 15
9.	RESOURCES CONSUMPTION	. 16
9.1.	Energy consumption	16
9.2.	Fuel consumption	16
9.3.	Heating oil or natural gas consumption	16
9.4.	Water consumption	16
10.	GREENHOUSE GAS EMMISIONS & CARBON FOOTPRINT	. 17
11.	HUMAN CONSUMPTION WATER MONITORING PROGRAM	. 17
12.	RAINWATER	. 17
13.	GROUNDWATER MONITORING PROGRAM	. 18
14.	SEWAGE TREATMENT & DISPOSAL	. 18



1. INTRODUCTION

Location

The airport of Mykonos, with an IATA code JMK, has been operating since 1971 and is located at 1.2 km to the south-east from the Town of Mykonos and at a very short distance of approximately 1.5km from the coastline of the island.

Administration

The airport administratively belongs to the Municipal Community of Mykonos, of the Municipality of Mykonos of the homonym Regional Unit that belongs to the Region of South Aegean.

Environmental licensing

Approved Environmental Terms			
E.T. Decision Reference number JMD 32650/04.11.1994			
	Ref. No. ок. 103324/18.04.2016		
E.T. Amendment Decision Reference	Ref. No. ок. 175511/15.10.2014		
number	Ref. No ок. 39773/26.09.2017		
	Ref. No ок. 2976/02.02.2018		

1.1. Airport Basic Data

Airport Basic Data					
Airport name IATA / ICAO	JMK / LGMK				
Airport position – Airport Reference Point (ARP)	Latitude: 37° 26' 14" N				
Altitude:	Longitude: 25° 20' 50" E 123.45m				
Number of runways			1		
Operation hours (high season)			0:01-24:00		
Runways	Length / Width Code		ode		
Runway	1,902m x 30m 16/34		6/34		
Full length of parallel taxiway	N/A				
Number of taxiways	2				
Anyon conocity	А	В	С	D	Е
Apron capacity	-	-	5	-	-
Employees	ŀ	ligh seas	on	Low s	eason
Fraport Greece (FG) employees		30	28		28
Employees of other companies		46	3 11		1
Terminal					
➤ Total area (m²)			9,000		
Other buildings and service/storage areas					
> RFF (m²)		Te	Temporarily housed in ISOBOX until completion of new RFF		
Parking Areas					
Car parking spaces				100	

Fraport Greece B S.A. Page: 6/18



Bus parking spaces	12
Taxi parking spaces	10

1.2. Airport Facilities

1.2.1. Fuel Handlers

Number of fuel handler companies	
Number of fuel handler companies operating at the Airport	2

Installations inside the airport		EKO	GISCO	HAFCO
Environmental Management System (EMS)	(YES/NO)	YES	YES	Not operating at the airport

1.2.2. Ground Handlers

Ground Handlers				
Number of ground handler companies operating a	at the airport			3
Installations inside the airport		SKYSERV	SWISSPORT	GOLDAIR
Vehicles (total number)		8	18	74
Environmental Management System (EMS)	(YES/NO)	YES	YES	YES

2. TRAFFIC DATA STATISTICS

2.1. Annual Traffic Data

Annual Traffic Data for the year 2018		
Overall Annual Air Traffic Movements ¹		17,267
Percent of increase or decrease in relation to the previous year		9.1%
Annual passenger traffic		1,395,787
Percent of increase or decrease in relation to the previous year		15.6%
Annual cargo transferred (tn)		93
Percent of increase or decrease in relation to the previous year		72.40%
Aircraft types		
Prevailing aircraft types for domestic flights		
Aircraft type	No. of	flights
A320	15	544
DH8D	8	64
B712	7	09
AT72	4	92

Fraport Greece B S.A. Page: 7/18

¹ Military and training flights not included.



AT75	453
A32A	395
B73H	296
EC35	268
AS55	174
A109	171
Other	1926
Prevailing aircraft types for international flights	
Aircraft type	No. of flights
A320	1964
A32A	1343
В73Н	824
A319	799
B712	547
C56X	444
B738	290
E190	227
CL60	218
E35L	212
Other	3107

2.2. High season traffic data

High season traffic data (June-September)		
Highest traffic month	July	
Air traffic movements during the month with highest traffic	4,503	
Air traffic movements daily average number during the month with highest traffic	145	

2.3. Low season traffic data

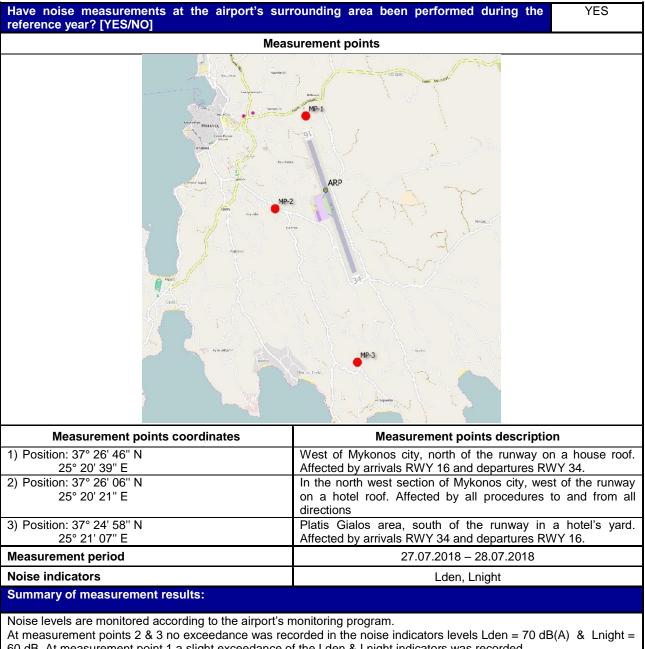
Low season traffic data (October-May)	
Lowest traffic month	January
Air traffic movements during the month with lowest traffic	78
Air traffic movements daily average number during the month with lowest traffic	4

Fraport Greece B S.A. Page: 8/18



3. **AIRCRAFT NOISE**

Noise measurements during the reference year

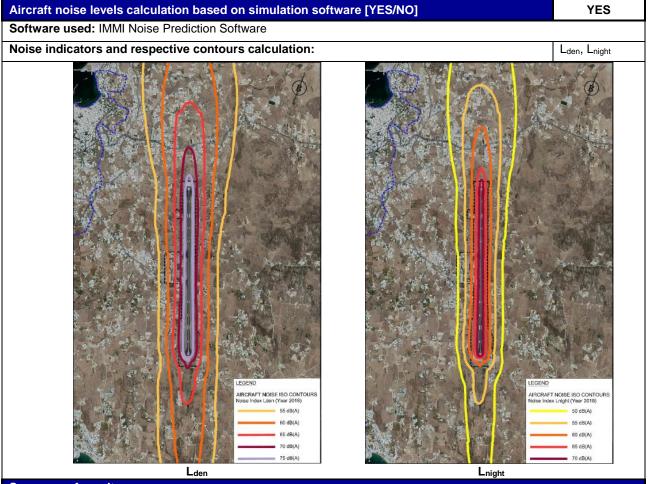


60 dB. At measurement point 1 a slight exceedance of the Lden & Lnight indicators was recorded.

Fraport Greece B S.A. Page: 9/18



3.2. Noise levels calculation based on noise simulation software



Summary of results:

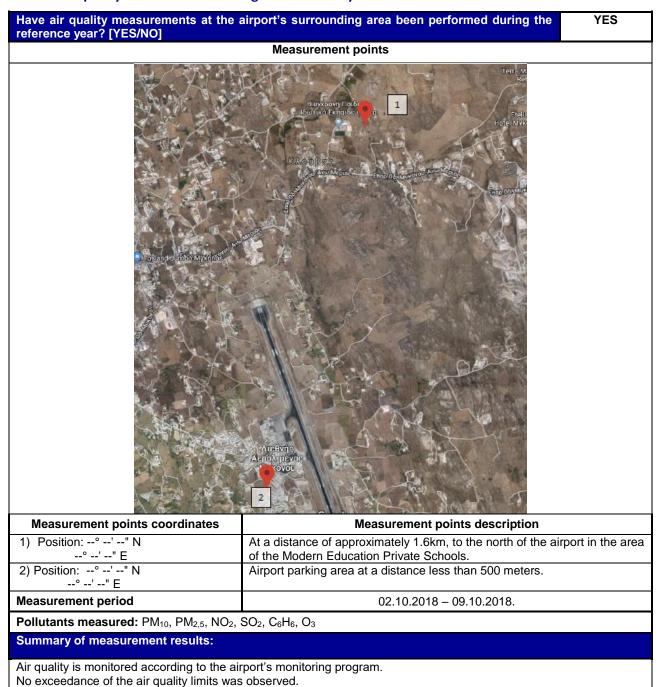
For the year 2018 some residential buildings within settlements that have an existing regulatory plan within a limited area in the vicinity of the airport are exposed to noise levels higher than the limits Lden = 70 dB(A) and Lnight = 60 dB(A).

Fraport Greece B S.A. Page: 10/18



4. AIR QUALITY

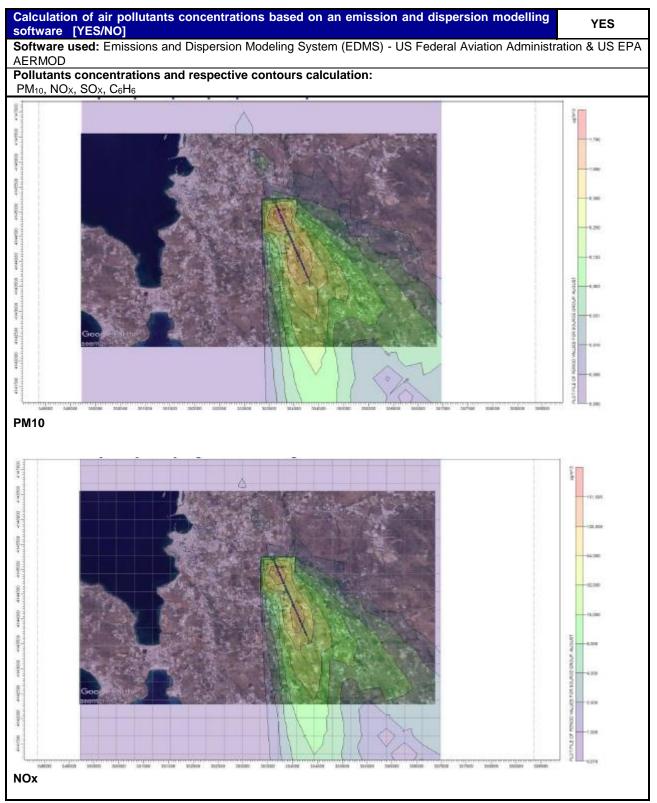
4.1. Air quality measurements during the reference year



Fraport Greece B S.A. Page: 11/18

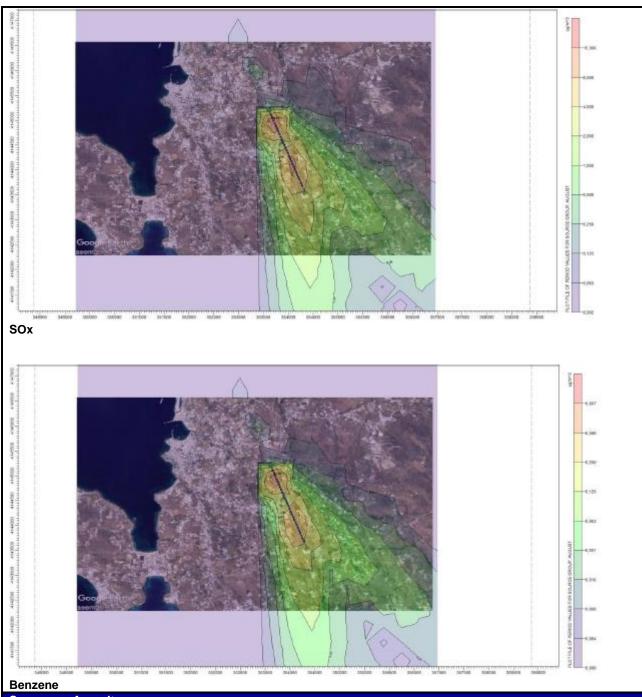


4.2. Air pollutants emission and dispersion modelling



Fraport Greece B S.A. Page: 12/18





Summary of results:

Air quality is monitored according to the airport's monitoring program.

No exceedance of the air quality limits was observed.

It is noted that the simulation of the ozone cycle is a difficult procedure the results of which are greatly dependent from the meteorological conditions and solar radiation data used in the photochemical model. The simulation of the specific pollutant is not possible.

Fraport Greece B S.A. Page: 13/18



5. WASTE MANAGEMENT

Waste management			
Waste	Collection	Management/Disposal	
Municipal solid waste	Collection and emptying of garbage bins by an FG contractor inside the airport	Collection and management by the Municipality of Mykonos	
Recyclables	Collection and emptying of garbage bins by an FG contractor inside the airport	Collection and management by the Municipality of Mykonos	
Used oils	Collection by licensed collector "Cytop S.A."	licensed collector "Cytop S.A." Collection and management by alternative management system "Appliances recycling S.A." Collection and management by alternative management system "Re-Battery S.A." Collection and management by alternative management system	
Electric & electronic waste	Collection by alternative management system "Appliances recycling S.A."		
Accumulators	Collection by alternative management system "Re-Battery S.A."		
Small batteries	Collection in special bins of the company AFIS S.A. inside the airport		
Used tires	Collection by alternative management system "ECOELASTIKA S.A."	Collection and management by alternative management system "ECOELASTIKA S.A."	

Notes:

- 1. Ground handlers and fuel handlers manage all the categories of waste they produce independently
- 2. The total quantities of the produced waste by category resulting from all activities of the airport are recorded by Fraport Greece B and submitted in the Electronic Waste Registry via the Annual Waste Producer Report as provided for by the applicable legislation.

6. ECOSYSTEM AROUND THE AIRPORT

6.1. Flora-Fauna

ECOSYSTEM AROUND THE AIRPORT	
Flora	
Are there protected zones of vegetation/habitats in the broader airport area? [YES/NO]	
(If YES) Short description:	
Fauna	
Are there protected zones of fauna/birds in the broader airport area? [YES/NO]	
(If YES) Short description:	

6.2. Ecologically fragile areas

The airport of Mykonos is outside the limits of protected areas included in the National Network of Protected Areas, at long distances from them.

Fraport Greece B S.A. Page: 14/18



In Mykonos there are no areas included in the NATURA 2000 network. The Natura 2000 network area which is closest to the airport is the area called "Nisides Mykonou" (Rineia, Chtapodia, Tragonisi)" with code GR4220027 which is listed as SPA, based on Directive 2009/147/EC on birds.

The "Wildlife Sanctuary" which is nearest to the airport is "Marathi (of Mykonos)" (K463) (GG 687/B/1995), which is to the north of the airport at a distance of approximately 1.2Km.

7. WILDLIFE HAZARD MANAGEMENT

Wildlife hazard management		
Extent of the problem (bird species):	Birdstrikes	
Columba livia (common pigeon)	3	
Larus michahellis (herring gull)	4	

Adopted measures:

The following reports have been submitted to the Department of Airports Operation (D3/B) of the Hellenic Civil Aviation Authority:

- "Wildlife hazard risk identification and management, Fraport Regional Airports of Greece A S.A., Reference period: 11 April - 31 December 2017"
- 2. "Wildlife hazard risk identification and management, Fraport Regional Airports of Greece B S.A., Reference period: 11 April 31 December 2017". These reports provide information about:
 - Bird and other animal species management is done by FG in all airports with the exception of Aktion and Chania airports where wildlife hazard management belongs to the Hellenic Air Force
 - Birdstrikes or other species strikes on aircrafts data refer to the period between April 11-December 31 2017
 - Birdstrikes or other species strikes on aircraft risk evaluation (strikes indicator is taken under account (birdstrikes number to the total ATMs)
 - Wildlife hazard management measures

Reference year summary results:

The number of strikes of birds or other animals to aircrafts cannot reduce the population of even endangered species, since only a limited number can be involved in a strike event (stochastic events). The loss of a limited number of animals cannot change the population status of the species.

8. CULTURAL HERITAGE

Have new cultural heritag	je properties been discover	ed during the reporting	period? [YES/NO]	NO
(if YES) Details provided in the table below:				
Location	Date of discovery	Type of discovery	Additional protection measures taken	

Fraport Greece B S.A. Page: 15/18



9. RESOURCES CONSUMPTION

9.1. Energy consumption

Energy consumption (monthly electric energy consumption, in Kwh)		
MONTH	Kwh	
January	83,424.91	
February	70,557.42	
March	82,575.78	
April	113,716.96	
May	170,860.33	
June	220,180.25	
July	134,006.63	
August	123,529.71	
September	93,308.56	
October	60,534.77	
November	42,522.70	
December	68,822.59	
Total annual electric energy consumption (in Kwh)	1,264,040.61	

9.2. Fuel consumption

Fuel consumption		
Number of FG vehicles at the airport	9	
Number of firefighting vehicles at the airport	3	
Total annual fuel consumption	Diesel (It)	9,821.36
Total annual fuel consumption	Unleaded gasoline (It)	12,136.31

9.3. Heating oil or natural gas consumption

Heating oil or natural gas consumption	
Total annual heating oil consumption (It)	7,000.00
Total annual heating natural gas consumption (m ³)	-

9.4. Water consumption

Water consumption	
Period	Consumption [m³]
Total annual consumption	20,000m³*

^{*}Estimation

Fraport Greece B S.A. Page: 16/18



10. GREENHOUSE GAS EMMISIONS & CARBON FOOTPRINT

Greenhouse gas emissions that were included in the carbon footprint calculation are the CO₂ emissions included in scope 1 & 2 of the GHG protocol:

- Scope 1: Direct GHG emissions that occur from sources that are owned and/or controlled by the airport.
- Scope 2: Indirect GHG emissions from the generation of purchased electricity, steam, heat or cooling consumed by the airport.

SOURCE FLOWS	TOTAL CO₂ EMISSIONS (t)	
SOURCE LEONS	2018	
Direct emissions form heating fuel (scope 1)	18.7	
Direct emissions from fuel used for fleet vehicles (scope 1)	42.6	
Direct emissions from fuel used for firefighting vehicles (scope 1)	13.1	
Direct emissions from fuel used for generators (scope 1)	11.2	
Indirect emissions from electricity consumption (scope 2)	769.8	
Total (t)	855.4	
Kilos CO₂/ passenger	0.61	

Notes:

Fraport Greece B committed to the monitoring, management and reduction of its airports carbon footprint. In order for this target to be achieved:

- Direct and indirect carbon emissions from all the emission sources in the airports' boundaries are calculated and reported, based on the GHG Protocol (scope 1 & 2)
- The airport is certified according to ISO 14064 regarding greenhouse gas emission by an independent certification body

11. HUMAN CONSUMPTION WATER MONITORING PROGRAM

Human consumption water quality	
Water supply (public water network or airport's boreholes)	Private borehole
Is sampling of the airport's water network performed? [YES/NO]	YES
(if YES) Sampling frequency:	Quarterly

Summary of results: The results of the chemical analyses show that the water supplied from the private drilling \underline{is} not potable due to the existence of high concentrations of Sodium and Chlorine (brackish water). Relevant information signs have been placed for the information of the public. The results of the microbiological and chemical analyses show that the parameters analysed as regards the airport's water network are within the legislative limits defined by the Ministerial Decision Γ1 (δ)/ΓΠ οικ. 67322/ GG 3282 B/19-9-2017 regarding the quality of human consumption water.

12. RAINWATER

RAINWATER (collection, treatment disposal and recipient)		[YES/NO]	
	Area	Collection/treatment/disposal	
	Apron and manoeuvring area	Collected in drainage ditches leading to the sea	YES

Fraport Greece B S.A. Page: 17/18



Other runoffs (runway etc.)	Collected in drainage ditches leading to the sea	YES
Treatment of rainwater by oil-sepa	rator	NO

13. GROUNDWATER MONITORING PROGRAM

Groundwater quality		
Is sampling of the airport's groundwater performed? [YES/NO]	YES	
(if YES) Sampling frequency:	According to the frequency specified by the ETs.	
Parameters analysed: pH, Conductivity, DO, TPH, BTEX, Heavy metals,		
Summary of results: Groundwater quality is monitored according to the airport's monitoring program. Due to the low level of the aquifer it was not possible to take underwater samples. EKO's facility is under remediation according to a programme approved by HAF.		

14. SEWAGE TREATMENT & DISPOSAL

Sewage		
Sewage network to the municipal waste water treatment plant (WWTP) YES		
Autonomous airport's waste water treatment plant (WWTP)		
Short description:		
Blue water		
Collection and disposal: Collection in septic tank and disposal to the municipal sewage network.		

Waste water treatment plant description (where applicable)		
Description of characteristics and condition of the airport's WWTP including possible problems. Type and frequency the effluent quality measurements		
Degree of treatment of airport's WWTP	N/A	
Treatment method	N/A	
Disposal of treated wastewater	N/A	
Sludge disposal	N/A	
Sampling frequency of WWTP effluent	N/A	
Parameters analysed	N/A	
Summary of quality of WWTP effluent	N/A	

Fraport Greece B S.A. Page: 18/18