

# **Environmental Bulletin of Kavala "Megas Alexandros" Airport (KVA)**

# Reference year 2019

**Fraport Greece** 

May 2020

Fraport Greece A S.A. Page: 1/19



# Environmental Bulletin KVA - 2019



# **Version Control**

Version	Revision	Description of Revision	Date
0	0		27/05/2020

Fraport Greece A S.A. Page: 3/19



# Environmental Bulletin KVA - 2019



# **Table of Contents**

Versio	on Control	3
Table	of Contents	5
1.	INTRODUCTION	б
1.1.	Airport Basic Data	е
1.2.	Airport Facilities	
1.2.1.		
1.2.2.	Ground Handlers	7
2.	TRAFFIC DATA STATISTICS	
2.1.	Annual Traffic Data	
2.2.	High season traffic data	
2.3.	Low season traffic data	8
3.	AIRCRAFT NOISE	9
3.1.	Noise measurements during the reference year	9
3.2.	Noise levels calculation based on noise simulation software	10
4.	AIR QUALITY	11
4.1.	Air quality measurements during the reference year	11
4.2.	Air pollutants emission and dispersion modelling	11
5.	WASTE MANAGEMENT	14
6.	ECOSYSTEM AROUND THE AIRPORT	14
6.1.	Flora-Fauna	14
<b>6.2.</b>	Ecologically fragile areas	15
<b>7.</b>	WILDLIFE HAZARD MANAGEMENT	15
8.	CULTURAL HERITAGE	16
9.	RESOURCES CONSUMPTION	16
9.1.	Energy consumption	16
9.2.	Fuel consumption	16
9.3.	'Heating oil or natural gas consumption	
9.4.	Water consumption	16
10.	GREENHOUSE GAS EMMISIONS & CARBON FOOTPRINT	17
11.	HUMAN CONSUMPTION WATER MONITORING PROGRAM	17
12.	RAINWATER	18
13.	GROUNDWATER MONITORING PROGRAM	18
14.	SEWAGE TREATMENT & DISPOSAL	19



#### 1. INTRODUCTION

#### Location

The Kavala "Megas Alexandros" airport is located at the east part of the Regional Unit of Kavala, at a distance of approximately 31 Km to the south-east of the city of Kavala and of approximately 7.5 Km to the south-west of Chrysoupoli settlement. The airport occupies an area of approximately 988 acres

#### **Administration**

The airport administratively belongs to the Municipality of Nestos and more specifically to the Municipal Unit of Keramoti and the Municipal Unit of Chrysoupoli in the area Agiasma Kavalas.

#### **Environmental licensing**

Approved Environmental Terms		
E.T. Decision Reference number	84821/95/08.07.1996	
E.T. Amendment Decision Reference number	105624/14.11.2006	
	200818/23.07.2012	
	172044/09.04.2014	
	24353/19.05.2017	
	37774/20.12.2017	

#### 1.1. Airport Basic Data

Airport Basic Data					
Airport name IATA / ICAO		KVA / LGKV			
Airport position – Airport Reference Point (ARP)		Latitude: 40° 54′ 48″ N Longitude: 24° 37′ 09″ E			
Altitude:			5m		
Number of runways			1		
Operation hours (summer)			07:30-23:00	)	
Operation hours (winter)		Monday - Friday 07:30 - 20:30 Saturday: 07:30 - 17:00 Sunday: 10:45 - 20:30			
Runways	L	.ength/Wid	th	С	ode
Runway	3	,000 m x 45	m	05R/23L	
Full length of parallel taxiway			3,000m		
Number of taxiways		5			
	Α	В	С	D	Е
Apron capacity	-	-	5	-	1 (MARS)
Employees		ligh seaso (31.8.2019			season 1.2019)
Fraport Greece (FG) employees		29		2	24
Employees of other companies		587 446		46	

Fraport Greece A S.A. Page: 6/19



Terminal	
> Total area (m²)	8,569.5
Other buildings and service/storage areas	
> RFF (m²)	734.84
Parking Areas	
Car parking spaces	240
Bus parking spaces	15
Taxi parking spaces	40

#### 1.2. Airport Facilities

#### 1.2.1. Fuel Handlers

Number of fuel handler companies				
Number of fuel handler companies operating a	t the Airport			3
Installations inside the airport		EKO	GISCO	HAFCO
Environmental Management System (EMS)	(YES/NO)	YES	YES	YES*

<sup>\*</sup>HAFCO facility was not operating during the reference year

#### 1.2.2. Ground Handlers

Ground Handlers			
Number of ground handler companies operating at the airpo	ort		3
Installations inside the airport	SKYSERV	SWISSPORT	GOLDAIR
Vehicles (total number)	6	11	11
Environmental Management System (EMS) (YES/NO	) YES	YES	YES

#### 2. TRAFFIC DATA STATISTICS

#### 2.1. Annual Traffic Data

Annual Traffic Data for the year 2019	
Overall Annual Air Traffic Movements <sup>1</sup>	3,465
Percent of increase or decrease in relation to the previous year	-16.5%
Annual passenger traffic	323,310
Percent of increase or decrease in relation to the previous year	-20.6%
Annual cargo transferred (tn)	99
Percent of increase or decrease in relation to the previous year	3.9%

Fraport Greece A S.A. Page: 7/19

 $<sup>^{\</sup>rm 1}$  Military and training flights not included.



THE PERSON OF TH	
ailing aircraft types for domestic flights	
Aircraft type	No. of flights
DH8D	996
P28	64
A32B	50
A321	45
C172	36
A320	35
DA40	19
DA42	14
A319	10
D62	10
Other	124
ailing aircraft types for international flights	
Aircraft type	No. of flights
A320	543
A319	336
B73H	329
A321	159
B73W	102
A32A	77
A32B	68
7\$8	54
B738	53
B737	46
Other	295

# 2.2. High season traffic data

High season traffic data (June-September)	
Highest traffic month	August
Air traffic movements during the month with highest traffic	590
Air traffic movements daily average number during the month with highest traffic	19

#### 2.3. Low season traffic data

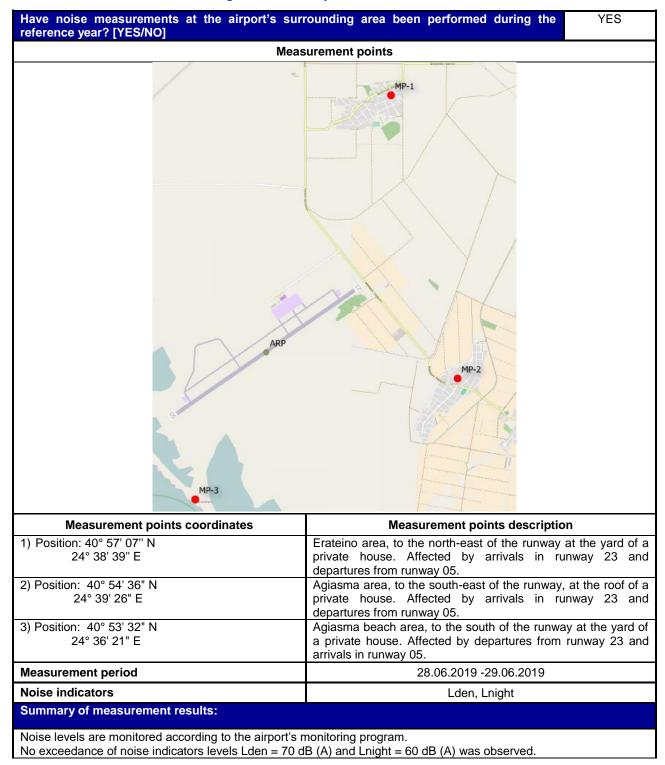
Low season traffic data (October-May)	
Lowest traffic month	February
Air traffic movements during the month with lowest traffic	94
Air traffic movements daily average number during the month with lowest traffic	3

Fraport Greece A S.A. Page: 8/19



#### 3. AIRCRAFT NOISE

#### 3.1. Noise measurements during the reference year



Fraport Greece A S.A. Page: 9/19



#### 3.2. Noise levels calculation based on noise simulation software

# Aircraft noise levels calculation based on simulation software [YES/NO] YES Software used: IMMI Noise Prediction Software (CNOSSOS EU assessment method based on Directive 2015/996/EU) L<sub>den</sub>, L<sub>night</sub> Noise indicators and respective contours calculation: 55 dB(A) 70 dB(A) L<sub>den</sub> $L_{night}$

#### Summary of results:

For the year 2019 no populations or buildings inside official settlement boundaries were found to be exposed to noise levels higher than the limits Lden =  $70 \, dB(A)$  and Lnight =  $60 \, dB(A)$ .

Fraport Greece A S.A. Page: 10/19



#### 4. AIR QUALITY

#### 4.1. Air quality measurements during the reference year

Have air quality measurements at the airport's streference year? [YES/NO]  Mea	surrounding area been performed during the surement points	NO*		
N/A				
Measurement points coordinates	Measurement points description			
1) Position:°'" N °' E	N/A			
2) Position:°'" N	N/A			
Measurement period	N/A			

Foliutants measured. N/A

#### **Summary of measurement results:**

According to the abovementioned monitoring program, which is an annex of the approved Environmental Impact Assessment Study, and based on the results of the measurements for 2018, no air pollution measurements were programmed for the year 2019 at the airport. Instead, a computational approach with the use of air pollution simulation software was planned, the results of which are presented in paragraph 4.2. The results of the 2018 air pollution measurement are available at the respective environmental bulletin, which is published at the company's website.

At the end of the two year period of the program, in May 2020, a Technical Evaluation Report was submitted to the Directorate for Climate Change and Air Pollution of the Ministry for Environment & Energy, with proposals for the most suitable in terms of effectiveness, air pollution & noise monitoring program for the years ahead.

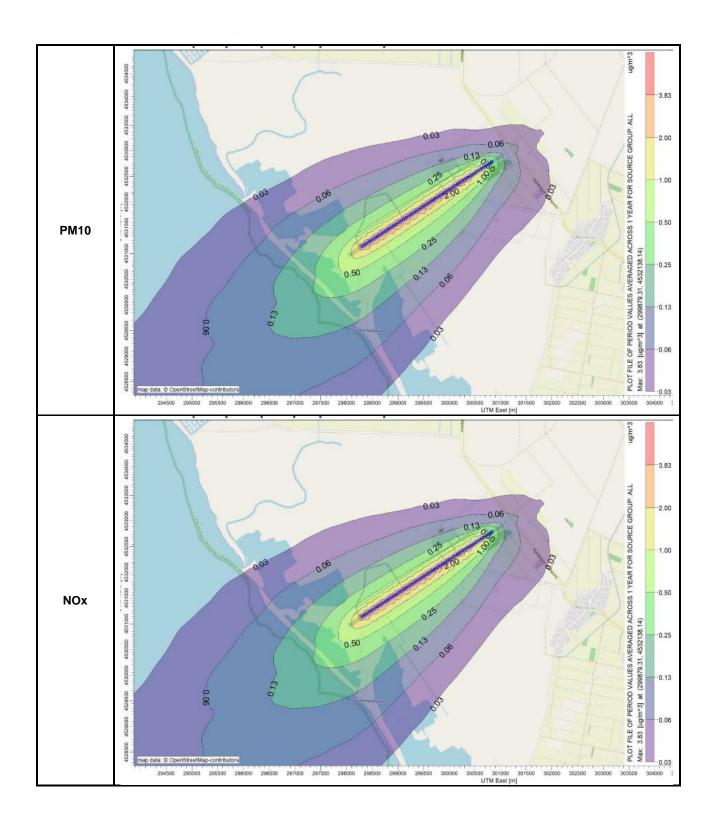
#### 4.2. Air pollutants emission and dispersion modelling

Calculation of air pollutants concentrations based on an emission and dispersion modellin software [YES/NO]	g YES
Software used: Aviation Environmental Design Tool (AEDT) - US Federal Aviation Adn	ninistration & US
Environmental Protection Agency AERMOD	
Pollutants concentrations and respective contours calculation:	
PM <sub>10</sub> , NO <sub>X</sub> , SO <sub>X</sub> , C <sub>6</sub> H <sub>6</sub>	

Fraport Greece A S.A. Page: 11/19

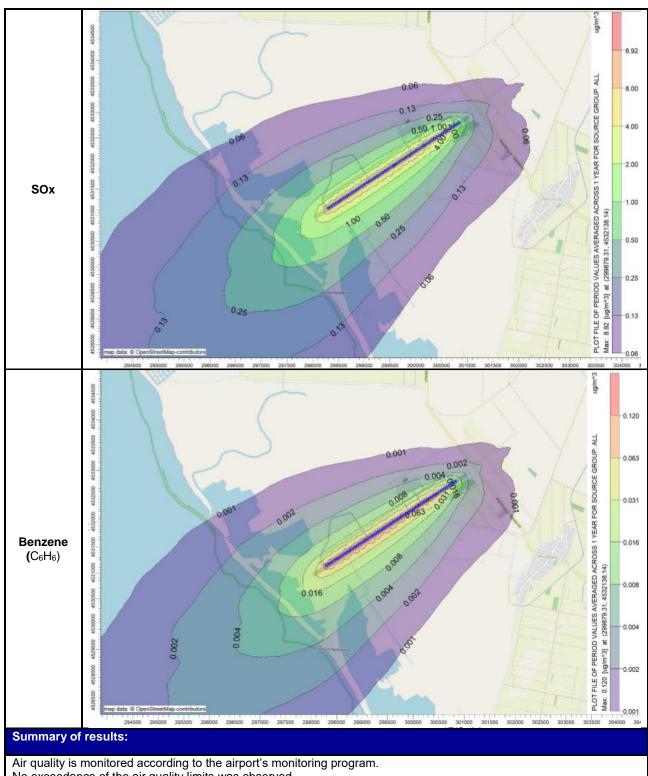
<sup>\*</sup>Fraport Greece, during the years 2018-2019, has implemented a noise & air pollution monitoring program, according to the Approved Environmental Terms of the airport. The monitoring program included the implementation of special simulation tools in combination with confirmation measurements, of air pollution and noise, in representative positions around the airport.





Fraport Greece A S.A. Page: 12/19





No exceedance of the air quality limits was observed.

Fraport Greece A S.A. Page: 13/19



#### 5. WASTE MANAGEMENT

Waste management			
Waste	Collection	Management/Disposal	
Recyclables (paper, plastic, metals, glass)	Separate collection by the Municipality of Nestos	Disposal at material recovery facility or transshipment for recycling	
Residues (Mixed Waste) and Bulky Waste	Collection by the Municipality of Nestos	Disposal in landfill	

#### Σημειώσεις:

- 1. Regarding the different categories of the MSW (recyclables, mixed waste), Airport Users handle their waste autonomously. The implementation of a central system by Fraport Greece is expected.
- 2. Regarding the "alternative management' waste categories (Waste lubricant oil WLO, WEEE, etc.):
  - i. Waste Lubricant Oil (WLO): Collection and management by authorized collector "CYTOP S.A."
  - ii. Waste Electrical & Electronic Equipment (WEEE): Collection and management by alternative management system "Appliances Recycling S.A."
  - iii. Accumulators: Collection and management by alternative management system "Re-Battery S.A."
  - iv. Small batteries: Collection and management by alternative management system "AFIS S.A."
  - v. Used tires: Collection and management by alternative management system "ECOELASTIKA S.A."
- 3. The total quantities of the produced waste by category resulting from all activities of the airport are recorded by Fraport Greece A and submitted in the Electronic Waste Registry via the Annual Waste Producer Report as provided for by the applicable legislation.

#### 6. ECOSYSTEM AROUND THE AIRPORT

#### 6.1. Flora-Fauna

ECOSYSTEM AROUND THE AIRPORT	
Flora	
Are there protected zones of vegetation/habitats in the broader airport area? [YES/NO]	YES
(If YES) Short description: The airport of Kavala is within the limits of the "National Park of Eastern Macedonia & Thrace" (NPEMT). The airport of Kavala is entirely located within Zone C1 of the NPEMT, which is listed as "Ecodevelopment Area" and within delimited Zones A1 to A5, which constitute "nature protection areas" of the NPEMT. Based on Joint Ministerial Decision 44549 (Government Gazette 497/Δ/17-10-2008), within Zone C1 of the NPEMT, the following is permitted among others: " The preservation, conservation, modernisation of the airport zone,, based on the applicable provisions".	
Are there protected zones of fauna/birds in the broader airport area? [YES/NO]	YES
(If YES) Short description: A small part of Kavala airport, at its north-north-west end, is located within area GR1150010 "DELTA OF NESTOS & LAGOONS OF KERAMOTI – GENERAL AREA & COASTAL ZONE" as well as within the area GR1150001 "DELTA OF NESTOS & LAGOONS OF KERAMOTI & THASOPOULA ISLAND". The area GR1150010, is listed as Site of Community Importance (SCI), based on Directive 92/43/EC and as Special Area of Conservation (SAC), based on L. 3937/2011. The area GR1150001, is listed as Special Protection Area (SPA), based on Directive 2009/147/EC.	

Fraport Greece A S.A. Page: 14/19



#### 6.2. Ecologically fragile areas

A small part of Kavala airport, at its north - north-west end, is located within area GR1150010 "DELTA OF NESTOS & LAGOONS OF KERAMOTI – GENERAL AREA & COASTAL ZONE" as well as within area GR1150001 "DELTA OF NESTOS & LAGOONS OF KERAMOTI & THASOPOULA ISLAND". Moreover, the airport of Kavala is located in its totality within Zone C1 of the "National Park of Eastern Macedonia & Thrace" (NPEMT).

#### 7. WILDLIFE HAZARD MANAGEMENT

Wildlife hazard management		
Extent of the problem (animal species):	Strikes (%)	
Falco tinnunculus (Common kestrel)	37%	
Larus michahellis (Yellow-legged gull)	16%	
Merops apiaster (Bee-eater)	16%	
Falco subbuteo (Eurasian hobby)	5%	
Corvus monedula (Jackdaw)	5%	
Motacilla flava (Yellow-wagtail)	5%	
Athene noctua (Little owl)	5%	
Corvus cornix (Hooded crow)	5%	
Not identified*	5%	
Adopted management	•	

#### Adopted measures:

- Pyrotechnics application by the use of signal pistols, as an additional short-term measure to disperse birds from the manoeuvring area
- Drainage ditches are periodically checked and if necessary cleaned, to ensure efficient water run-off and, thus, reducing the attractiveness of the airside to the wildlife
- Systematic grass cutting at the airside
- Fence maintenance
- Trapping of mammals (mainly stray cats and dogs) that may be found at the manoeuvring area by the use of trap and under the permit received by the ministry of Environment & Energy "Monitoring and trapping birds and mammals population at the 14 regional airports operated by Fraport Greece" (Permit: 165654/142, 12/2/2018)
- Systematic monitoring and census of bird species populations on and off-airport (in a distance of 13km from the airport) and mapping of their habitat and the areas that are attractive to birds
- Seminar awareness video on the identification and safe removal of reptiles and information about the snake species at Kavala, under the collaboration with the Lalitsa Non-Profit Association
- Awareness video on the safe handling of stray dogs
- In collaboration with the Hellenic Electricity Distribution Network Operator special equipment was placed at an electricity supply pole to avoid the nesting of the White storks at the Landside
- Holding of the wildlife strike committee, to raise awareness across the airport users and local authorities about the risk of the wildlife strikes on aircraft and the measures obtained to eliminate such a risk

#### Reference year summary results:

Hellenic Civil Aviation Authority receives annual reports referring to the risk assessment of the wildlife hazard as well as to the wildlife hazard management at the 12 regional airports operating by Fraport Greece. Aktion Airport and Chania Airport "loannis Daskalogiannis" are excluded, in accordance with the Concession Agreement, Annex 20, paragraph 6.3.3 & 6.3.4.

\*"Not identified" refers to birdstrikes evidence (e.g. blood or part of feathers) that does not allow the bird species identification

Fraport Greece A S.A. Page: 15/19



#### 8. CULTURAL HERITAGE

Have new cultural heritage properties been discovered during the reporting period? [YES/NO]			NO	
(if YES) Details provided in th	e table below:			
Location	Date of discovery	Type of discovery	Additional protection taken	n measures

# 9. RESOURCES CONSUMPTION

#### 9.1. Energy consumption

Energy consumption (monthly electric energy consumption, in Kwh)	
MONTH Kwh	
Total annual electric energy consumption (in Kwh)	2,170,223

#### 9.2. Fuel consumption

Fuel consumption		
Number of FG vehicles at the airport	14	
Number of firefighting vehicles at the airport	5	
Total annual fuel consumption	Diesel (It)	19,088
Total annual fuel consumption	Unleaded gasoline (It)	111

#### 9.3. 'Heating oil or natural gas consumption

Heating oil or natural gas consumption	
Total annual heating oil consumption (It)	-*
Total annual heating natural gas consumption (m³)	N/A

<sup>\*</sup>Heating and cooling is achieved via heat pumps

#### 9.4. Water consumption

Water consumption	
Period	Consumption [m³]
Total annual consumption	4,183

Fraport Greece A S.A. Page: 16/19



#### 10. GREENHOUSE GAS EMMISIONS & CARBON FOOTPRINT

Greenhouse gas emissions that were included in the carbon footprint calculation are the  $CO_2$  emissions included in scope 1 & 2 of the GHG protocol:

- Scope 1: Direct GHG emissions that occur from sources that are owned and/or controlled by the airport.
- Scope 2: Indirect GHG emissions from the generation of purchased electricity, steam, heat or cooling consumed by the airport.

SOURCE FLOWS	TOTAL CO <sub>2</sub> EMISSIONS (t)	
COURCETEONS	2019	
Direct emissions form heating fuel (scope 1)	0.0	
Direct emissions from fuel used for fleet vehicles (scope 1)	32.8	
Direct emissions from fuel used for firefighting vehicles (scope 1)	18.4	
Direct emissions from fuel used for generators (scope 1)	6.2	
Indirect emissions from electricity consumption (scope 2)	1,384.6	
Total (t)	1,442.0	
Kg CO2 /passenger	4.46	

#### Notes:

Fraport Greece A is committed to the monitoring, management and reduction of its airports carbon footprint. In order for this target to be achieved:

- Direct and indirect carbon emissions from all the emission sources in the airports' boundaries are calculated and reported, based on the GHG Protocol (scope 1 & 2)
- The airport was certified during the reference year according to ISO 14064 regarding greenhouse gas emission by an independent certification body

#### 11. HUMAN CONSUMPTION WATER MONITORING PROGRAM

Human consumption water quality		
Water supply (public water network or airport's boreholes)	Municipal Water & Sewage Company (DEYA) of Nestos	
Is sampling of the airport's water network performed? [YES/NO]	YES	
(if YES) Sampling frequency:	Quarterly	

**Summary of results:** The results of the microbiological and chemical analyses show that the parameters analysed as regards the airport's water network are <u>within the legislative limits</u> defined by the Ministerial Decision Γ1 (δ)/ΓΠ οικ. 67322/ GG 3282 B/19-9-2017 regarding the quality of human consumption water.

Fraport Greece A S.A. Page: 17/19



# **12. RAINWATER**

RAINWATER (collection, treatm	nent disposal and recipient)	[YES/NO]
Area Collection/treatment/disposal		
Apron and manoeuvring area	Collected in drainage ditches leading to the sea	YES
Other runoffs (runway etc.)	Other runoffs (runway etc.)  Collected in drainage ditches leading to the sea	
Treatment of rainwater by oil-separator		NO*
Rainwater quality		
Is sampling of the airport's rainwater performed? [YES/NO] YES		
(if YES) Sampling frequency::		Yearly
<b>Parameters analyzed:</b> pH, conductivity,TSS, DO, NO <sub>3</sub> , NO <sub>2</sub> , Oil & grease, BOD, COD, Total Petroleum Hydrocarbons (TPH), PAHs, BTEX, Heavy metals,PCBs, Detergents		
Summary of results: Surface rainwater quality is monitored according to the airport's monitoring program.  Due to the absence of designated recipients and relevant national quality limits for surface rainwater, the Environmental Health & Safety Guidelines of the International Finance Corporation (IFC) are adopted. According to FG's analyses results and based on the abovementioned specifications, the airport's rainwater environmental condition is adequate and no further treatment measure is necessary.		

# 13. GROUNDWATER MONITORING PROGRAM

Groundwater quality		
Is sampling of the airport's groundwater performed? [YES/NO]	YES	
(if YES) Sampling frequency::	Yearly	
<b>Parameters analyzed:</b> pH, conductivity,TSS, DO, NO <sub>3</sub> , NO <sub>2</sub> , Oil & grease, BOD, COD, Total Petroleum Hydrocarbons (TPH), PAHs, BTEX, Heavy metals,PCBs, Detergents		
Summary of results:  Groundwater quality is monitored according to the airport's monitoring program. In addition, the fuel handling companies monitor the quality of groundwater according to the environmental terms. According to FG's analyses results,, the environmental monitoring reports of the fuel handlers, and based on the New Dutch List (2009) which is adopted in the absence of relevant national specifications/limits, the environmental condition of the ground water is found adequate and no decontamination measures are necessary.		

Fraport Greece A S.A. Page: 18/19



# 14. SEWAGE TREATMENT & DISPOSAL

Sewage		
Sewage network to the municipal waste water treatment plant (WWTP)  YES		
Autonomous airport's waste water treatment plant (WWTP)		
Short description:		
Blue water		
Collection and disposal:		

Waste water treatment plant description (where applicable)		
Description of characteristics and condition of the the effluent quality measurements	airport's WWTP including possible problems. Type and frequency of	
Degree of treatment of airport's WWTP	N/A	
Treatment method	N/A	
Disposal of treated wastewater	N/A	
Sludge disposal	N/A	
Sampling frequency of WWTP effluent	N/A	
Parameters analysed	N/A	
Summary of quality of WWTP effluent	N/A	

Fraport Greece A S.A. Page: 19/19