

Environmental Bulletin of Zakinthos "Dionisios Solomos" Airport (ZTH)

Reference year 2019

Fraport Greece

May 2020

PAGE INTENTIONALLY LEFT BLANK



Version Control

Version	Revision	Description of Revision	Date
0	0		27/05/2020

PAGE INTENTIONALLY LEFT BLANK



Table of Contents

Versio	n Control	3
Table	of Contents	5
1.	INTRODUCTION	5
1.1.	Airport Basic Data	
1.2.	Airport Facilities	
1.2.1.	Fuel Handlers	
1.2.2.	Ground Handlers	
2.	TRAFFIC DATA STATISTICS	
2.1.	Annual Traffic Data	
2.2.	High season traffic data	
2.3.	Low season traffic data	
3.	AIRCRAFT NOISE	
3.1.	Noise measurements during the reference year	
3.2.	Noise levels calculation based on noise simulation software10	
4.	AIR QUALITY	
4.1.	Air quality measurements during the reference year	
4.2.	Air pollutants emission and dispersion modelling12	
5.	WASTE MANAGEMENT	ł
6.	ECOSYSTEM AROUND THE AIRPORT	5
6.1.	Flora-Fauna1	
6.2.	Ecologically fragile areas1	5
7.	WILDLIFE HAZARD MANAGEMENT1	5
8.	CULTURAL HERITAGE	5
9.	RESOURCES CONSUMPTION	7
9.1.	Energy consumption1	7
9.2.	Fuel consumption1	
9.3.	'Heating oil or natural gas consumption12	
9.4.	Water consumption1	
10.	GREENHOUSE GAS EMMISIONS & CARBON FOOTPRINT	3
11.	HUMAN CONSUMPTION WATER MONITORING PROGRAM	3
12.	RAINWATER)
13.	GROUNDWATER MONITORING PROGRAM)
14.	SEWAGE TREATMENT & DISPOSAL)



1. INTRODUCTION

Location

"Dionysios Solomos" airport of Zakinthos (ZTH) is located at the area Ampelokipoi, at 6 km from the capital of Zakinthos and at 1 km from Laganas area. The airport occupies an area of approximately 210 acres (850,000 s.m.).

Administration

The airport administratively belongs to the Municipality of Zakinthos that consists of Zakinthos Island and the small remote islands Strofades that are to the south of the island, in the Region of Ionian Islands.

Environmental licensing

Approved Environmental Terms		
E.T. Decision Reference number	43392/96/17.02.1997	
E.T. Amendment Decision Reference	175512/15.10.2014	
number	36893/24.11.2017	

1.1. Airport Basic Data

Airport Basic Data					
Airport name IATA / ICAO			ZTH / LGZA	١	
Airport position – Airport Reference Point (ARP)		Latitude: 37° 45' 03" N Longitude: 20° 53' 03" E			
Altitude:			5m		
Number of runways			1		
Operation hours (summer)			05:00-22:00)	
Operation hours (winter)		Monday: 10:30 - 20:30 Tuesday/Wednesday: 09:30 - 15:30 Thursday/Saturday: 08:30-19:00 Friday: 10:30 - 21:00 Sunday: 13:00-21:00			
Runways	L	Length/Width Code			ode
Runway	2	2,228 m x 45 m 16/34			6/34
Full length of parallel taxiway		N/A			
Number of taxiways		3			
Apron capacity	A	В	С	D	E
	-	-	4	3	-
Employees		High seasc (31.8.2019			eason .2019)
Fraport Greece (FG) employees		23		2	22
Employees of other companies 582		2	93		
Terminal					
Total area (m ²)					12,659
Other buildings and service/storage areas					
> RFF (m²)					1,276
Parking Areas					



Car parking spaces	220
Bus parking spaces	20
Taxi parking spaces	30

1.2. Airport Facilities

1.2.1. Fuel Handlers

Number of fuel handler companies				
Number of fuel handler companies operating a	t the Airport			3
Installations inside the airport		EKO	GISCO	HAFCO
Environmental Management System (EMS)	(YES/NO)	YES	YES	YES

1.2.2. Ground Handlers

Ground Handlers				
Number of ground handler companies operating	at the airport			3
Installations inside the airport		SKYSERV	SWISSPORT	GOLDAIR
Vehicles (total number)		17	25	79
Environmental Management System (EMS)	(YES/NO)	YES	YES	YES

2. TRAFFIC DATA STATISTICS

2.1. Annual Traffic Data

Annual Traffic Data for the year 2019		
Overall Annual Air Traffic Movements ¹		13,196
Percent of increase or decrease in relation to the previous year		0.3%
Annual passenger traffic		1,810,427
Percent of increase or decrease in relation to the previous year		0.5%
Annual cargo transferred (tn)		4
Percent of increase or decrease in relation to the previous year		
Aircraft types		
Prevailing aircraft types for domestic flights		
Aircraft type	No. of	flights
AT45	6	46
AT72	4	64
AT75	3	14
DH8D	2	28
AT46	1	64
A320	1	29

¹ Military and training flights not included.



A32A	46
AT43	26
B463	25
PA3	16
Other	192
Prevailing aircraft types for international flights	
Aircraft type	No. of flights
B73H	3,656
B738	1.465
A320	1.335
A321	948
A32A	370
A32B	368
A319	363
B75W	334
B733	322
B712	304
Other	1,481

2.2. High season traffic data

High season traffic data (June-September)	
Highest traffic month	August
Air traffic movements during the month with highest traffic	2,840
Air traffic movements daily average number during the month with highest traffic	92

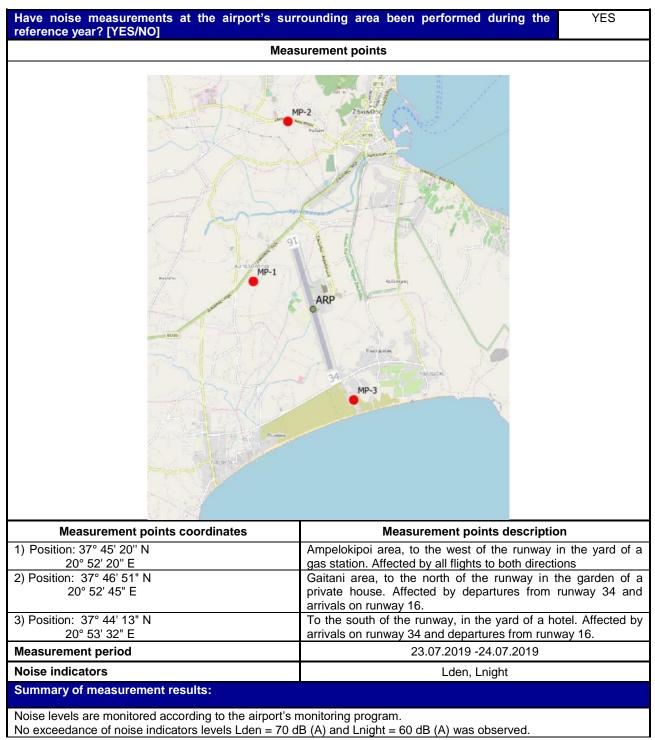
2.3. Low season traffic data

Low season traffic data (October-May)		
Lowest traffic month	February	
Air traffic movements during the month with lowest traffic	90	
Air traffic movements daily average number during the month with lowest traffic	3	



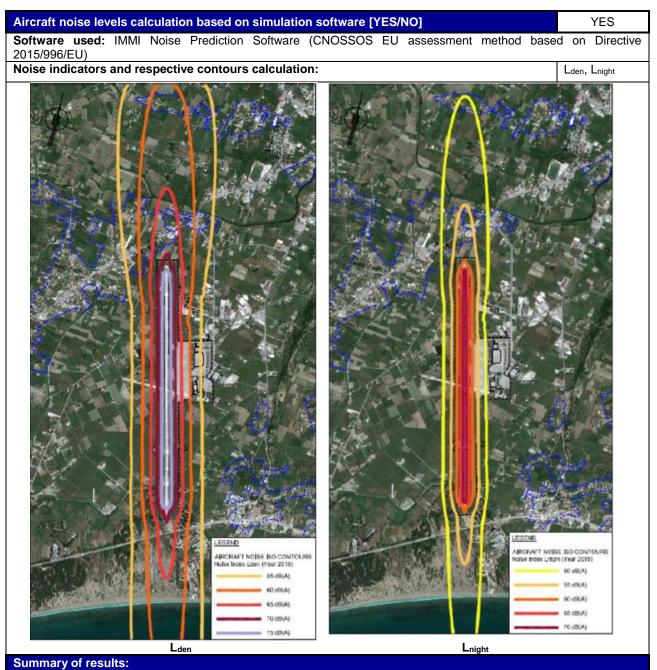
3. AIRCRAFT NOISE

3.1. Noise measurements during the reference year





3.2. Noise levels calculation based on noise simulation software



For the year 2019 no populations or buildings inside official settlement boundaries were found to be exposed to noise levels higher than the limits Lden = 70 dB(A) and Lnight = 60 dB(A).



4. AIR QUALITY

4.1. Air quality measurements during the reference year

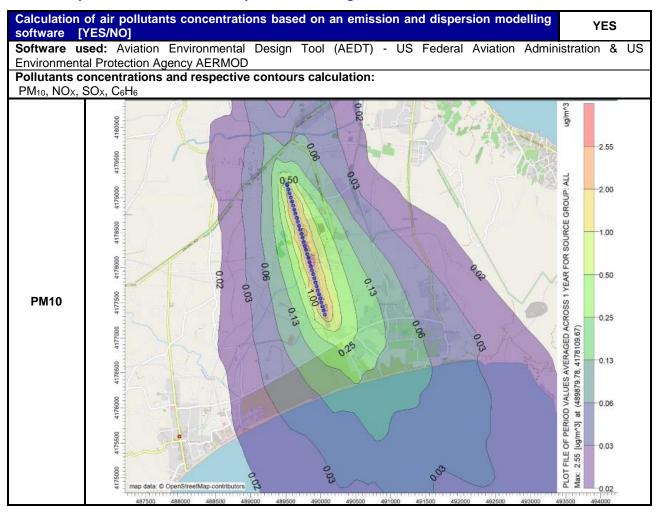
Have air quality measurements at the a reference year? [YES/NO]	irport's surrounding area been performed during the NO*			
Measurement points				
	N/A			
Measurement points coordinates	Measurement points description			
1) Position:°'" N °' E	N/A			
2) Position:°'" N °'" E	N/A			
Measurement period	N/A			
Pollutants measured: N/A				
Summary of measurement results:				
according to the Approved Environmental of special simulation tools in combina representative positions around the airport According to the abovementioned monito Assessment Study, and based on the resp programmed for the year 2019 at the a simulation software was planned, the resp	8-2019, has implemented a noise & air pollution monitoring program, Terms of the airport. The monitoring program included the implementation tion with confirmation measurements, of air pollution and noise, in t. pring program, which is an annex of the approved Environmental Impact sults of the measurements for 2018, no air pollution measurements were airport. Instead, a computational approach with the use of air pollution ults of which are presented in paragraph 4.2. The results of the 2018 air ne respective environmental bulletin, which is published at the company's			

website.

At the end of the two year period of the program, in May 2020, a Technical Evaluation Report was submitted to the Directorate for Climate Change and Air Pollution of the Ministry for Environment & Energy, with proposals for the most suitable in terms of effectiveness, air pollution & noise monitoring program for the years ahead.

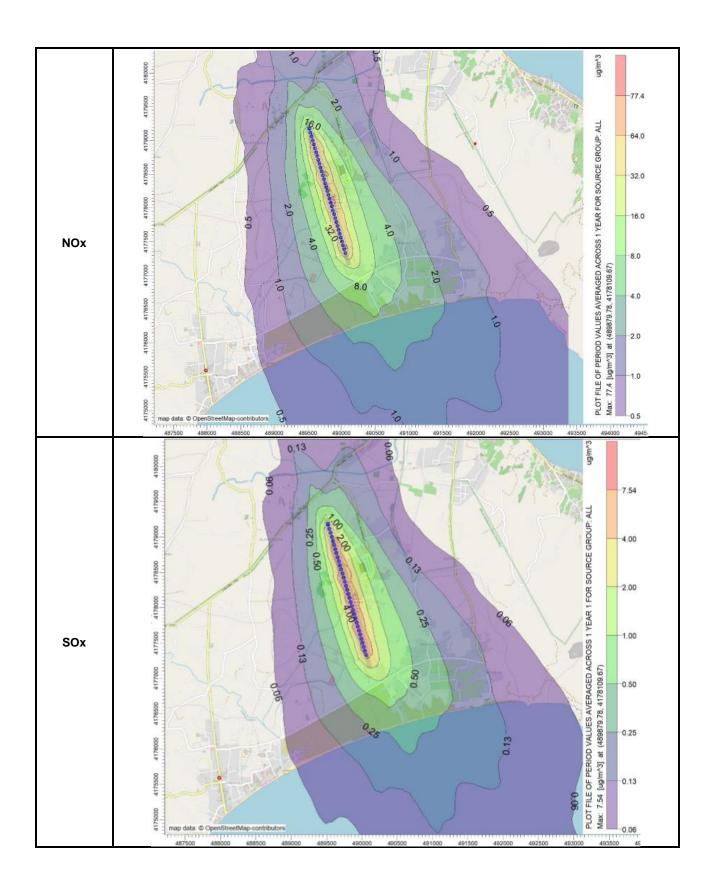


4.2. Air pollutants emission and dispersion modelling



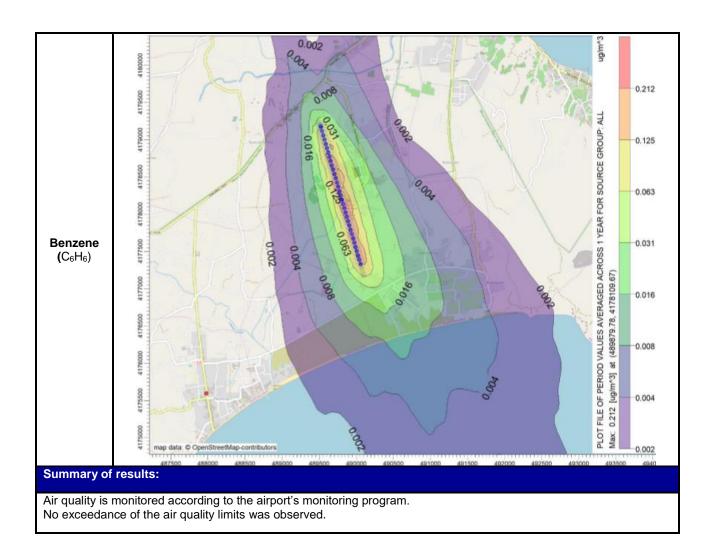
Environmental Bulletin ZTH - 2019





Environmental Bulletin ZTH - 2019





5. WASTE MANAGEMENT

Waste management		
Waste	Collection	Management/Disposal
Recyclables (paper, plastic, metals, glass)	Separate collection by Zakinthos solid waste management body	Disposal at material recovery facility for recycling
Residues (Mixed Waste) and Bulky Waste	collection by Zakinthos solid waste management body	Disposal in landfill

Σημειώσεις:

1. Regarding the different categories of the MSW (recyclables, mixed waste), Airport Users handle their waste autonomously. The implementation of a central system by Fraport Greece is expected.

Regarding the "alternative management' waste categories (Waste lubricant oil WLO, WEEE, etc.): i. Waste Lubricant Oil (WLO): Collection and management by authorized collector "CYTOP S.A." 2.

ii. Waste Electrical & Electronic Equipment (WEEE): Collection and management by alternative management system "Appliances Recycling S.A."

Accumulators: Collection and management by alternative management system "Re-Battery S.A." iii.



W	Waste management			
	Waste	Collection	Management/Disposal	
3.	v. Used tires: Collection and mana The total quantities of the produce	management by alternative managemen agement by alternative management sys ed waste by category resulting from all a in the Electronic Waste Registry via th slation.	tem "ECOELASTIKA S.A." activities of the airport are recorded by	

6. ECOSYSTEM AROUND THE AIRPORT

6.1. Flora-Fauna

Flora	
Are there protected zones of vegetation/habitats in the broader airport area? [YES/NO]	YES
<i>(If YES)</i> Short description: Zakinthos airport is located within the limits of the National Marine Park of Zakinthos (NMPZ). Part of the airport is located within the protected area "Lagana Gulf of Zakinthos and Islands Marathonisi and Pelouzo" with code GR2210002.	
Fauna	
Are there protected zones of fauna/birds in the broader airport area? [YES/NO]	YES
<i>(If YES)</i> Short description: The airport of Zakinthos is located within the National Marine Park of Zakinthos (NMPZ). The Marine Park includes the marine area and the islands of Laganas Gulf, the sea turtles egg-laying beaches and a land zone surrounding the latter, the Keri Lake wetland and Strofades Islands. The islands are of high ecological value, mainly due to the migratory avifauna observed. Due to	

6.2. Ecologically fragile areas

The airport of Zakinthos is located within the National Marine Park of Zakinthos (NMPZ). Part of the airport is located within the protected area "Lagana Gulf of Zakinthos and Islands Marathonisi and Pelouzo" with code GR2210002.

7. WILDLIFE HAZARD MANAGEMENT

Wildlife hazard management		
Extent of the problem (animal species):	Strikes (%)	
Not identified*	20%	
Hirundo rustica (Barn swallow)	15%	
Delichon urbicum (Common house martin)	10%	
Larus michahellis (Yellow-legged gull)	5%	
Pluvialis apricaria (Golden plover)	5%	
Falco naumanni (Lesser kestrel)	5%	
Athene noctua (Little owl)	5%	
Egretta garzetta (Little egret)	5%	

Environmental Bulletin ZTH - 2019



Calandrella brachydactyla (Greater short-toed lark)	5%	
Passer domesticus (House sparrow)	5%	
Chloris chloris (Greenfinch) 5%		
Circus pygargus (Montagu's harrier), Galerida cristata (Crested lark)	5%	
Hedgehog	5%	
Turtle	5%	
Adopted measures :		
 Drainage ditches are periodically checked and if necessary cleaned, to ensure reducing the attractiveness of the airside to the wildlife 	efficient water run-off and, thus,	
Systematic grass cutting at the airside		
Fence maintenance		
 Trapping of mammals (mainly stray cats and dogs) that may be found at the manoeuvring area by the use of trap and under the permit received by the ministry of Environment & Energy "Monitoring and trapping birds and mammals population at the 14 regional airports operated by Fraport Greece" (Permit: 165654/142, 12/2/2018) 		
• Confirmation by the Zakynthos Forest Commission for the ban of hunting and the prohibition of training the dogs used at the hunting, all year round, at the airport surroundings (up to a distance of 400m)		
 Systematic monitoring and census of bird species populations on and off-airporairport) and mapping of their habitat and the areas that are attractive to birds 	ort (in a distance of 13km from the	
• Seminar awareness video on the identification and safe removal of reptiles and information about the snake species at Zakinthos, under the collaboration with the Lalitsa Non-Profit Association		
 Awareness video on the safe handling of stray dogs 		
Reference year summary results: Hellenic Civil Aviation Authority receives annual reports referring to the risk assess as to the wildlife hazard management at the 12 regional airports operating by Fr Chania Airport "loannis Daskalogiannis" are excluded, in accordance with the Co paragraph 6.3.3 & 6.3.4.	aport Greece. Aktion Airport and	
*"Not identified" refers to birdstrikes evidence (e.g. blood or part of feathers) that identification	does not allow the bird species	

8. CULTURAL HERITAGE

Have new cultural heritage properties been discovered during the reporting period? [YES/NO]				NO	
(if YES) Details provided in the table below:					
Location	Date of discovery	Type of discovery	Additional protection measures taken		



9. **RESOURCES CONSUMPTION**

9.1. Energy consumption

Energy consumption (monthly electric energy consumption, in Kwh)		
MONTH Kwh		
Total annual electric energy consumption (in Kwh)	1,946,206	

9.2. Fuel consumption

Fuel consumption			
Number of FG vehicles at the airport 10			
Number of firefighting vehicles at the airport	Management by H.A.F.		
Total annual fuel consumption	Diesel (It)	2,661	
	Unleaded gasoline (It)	65	

9.3. 'Heating oil or natural gas consumption

Heating oil or natural gas consumption		
Total annual heating oil consumption (It)	-*	
Total annual heating natural gas consumption (m ³)	N/A	

*Heating and cooling is achieved via heat pumps

9.4. Water consumption

Water consumption	
Period	Consumption [m ³]
Total annual consumption	5,000*

*Estimation



10. GREENHOUSE GAS EMMISIONS & CARBON FOOTPRINT

Greenhouse gas emissions that were included in the carbon footprint calculation are the CO_2 emissions included in scope 1 & 2 of the GHG protocol:

- Scope 1: Direct GHG emissions that occur from sources that are owned and/or controlled by the airport.
- Scope 2: Indirect GHG emissions from the generation of purchased electricity, steam, heat or cooling consumed by the airport.

SOURCE FLOWS	TOTAL CO ₂ EMISSIONS (t) 2019
Direct emissions form heating fuel (scope 1)	40.0
Direct emissions from fuel used for fleet vehicles (scope 1)	27.9
Direct emissions from fuel used for firefighting vehicles (scope 1)	11.2
Direct emissions from fuel used for generators (scope 1)	11.0
Indirect emissions from electricity consumption (scope 2)	2,536.7
Total (t)	2,626.8
Kg CO2 /passenger	1.45

Notes:

Fraport Greece A is committed to the monitoring, management and reduction of its airports carbon footprint. In order for this target to be achieved:

- Direct and indirect carbon emissions from all the emission sources in the airports' boundaries are calculated and reported, based on the GHG Protocol (scope 1 & 2)
- The airport was certified during the reference year according to ISO 14064 regarding greenhouse gas emission by an independent certification body

11. HUMAN CONSUMPTION WATER MONITORING PROGRAM

Human consumption water quality		
Water supply (public water network or airport's boreholes)	Municipal Water & Sewage Company (DEYA) of Zakinthos	
Is sampling of the airport's water network performed? [YES/NO]	YES	
(if YES) Sampling frequency:		
Summary of results: The results of the chemical analyses show that the water supplied from the DEYA of Zakinthos is <u>not potable</u> due to the existence of high concentrations of Sodium and Chlorine (brackish water). The other results of the microbiological and chemical analyses show that the parameters analysed as regards the airport's water network are <u>within the legislative limits</u> defined by the Ministerial Decision $\Gamma1$ (δ)/ $\Gamma\Pi$ or. 67322/ GG 3282 B/19-9-2017 regarding the quality of human consumption water.		



12. RAINWATER

RAINWATER (collection, treatment disposal and recipient)			[YES/NO]	
Area Collection/treatment/disposal				
Apron and manoeuvring area	Collected in drainage ditches leading to the sea		YES	
Other runoffs (runway etc.)	Collected in drainage ditches leading to the sea			
Treatment of rainwater by oil-separator			NO*	
Rainwater quality				
Is sampling of the airport's rainwater performed? [YES/NO]			YES	
(if YES) Sampling frequency::			'early	
Parameters analyzed: pH, conductivity,TSS, DO, NO ₃ , NO ₂ , Oil & grease, BOD, COD, Total Petroleum Hydrocarbons (TPH), PAHs, BTEX, Heavy metals,PCBs, Detergents				
Due to the absence of desig	itored according to the airport's monitoring program. nated recipients and relevant national quality limits for			

Due to the absence of designated recipients and relevant national quality limits for surface rainwater, the Environmental Health & Safety Guidelines of the International Finance Corporation (IFC) are adopted. According to FG's analyses results and based on the abovementioned specifications, the airport's rainwater environmental condition is adequate and no further treatment measure is necessary.

* According to the approved environmental terms of Zakinthos airport four properly dimensioned sand collectors have been constructed in order for the rainwater to be discharged to the natural recipient free of pollutants.

13. GROUNDWATER MONITORING PROGRAM

Groundwater quality		
Is sampling of the airport's groundwater performed? [YES/NO]	YES	
(if YES) Sampling frequency::	Yearly	
Parameters analyzed: pH, conductivity,TSS, DO, NO ₃ , NO ₂ , Oil & grease, BOD, C Hydrocarbons (TPH), PAHs, BTEX, Heavy metals,PCBs, Detergents	COD, Total Petroleum	
Summary of results:		

Groundwater quality is monitored according to the airport's monitoring program. In addition, the fuel handling companies monitor the quality of groundwater according to the environmental terms. According to FG's analyses results,, the environmental monitoring reports of the fuel handlers, and based on the New Dutch List (2009) which is adopted in the absence of relevant national specifications/limits, the environmental condition of the ground water is found adequate and no decontamination measures are necessary.



14. SEWAGE TREATMENT & DISPOSAL

Sewage		
Sewage network to the municipal waste water treatment plant (WWTP)	YES	
Autonomous airport's waste water treatment plant (WWTP)	NO	
Short description: Blue water		
Collection and disposal: Collection in septic tank and disposal to the municipal sewage network.		
Waste water treatment plant description (where applicable)		
Description of characteristics and condition of the airport's WWTP including possible pro	oblems. Type and frequency of	

the effluent quality measurements		
Degree of treatment of airport's WWTP	N/A	
Treatment method	N/A	
Disposal of treated wastewater	N/A	
Sludge disposal	N/A	
Sampling frequency of WWTP effluent	N/A	
Parameters analysed	N/A	
Summary of quality of WWTP effluent	N/A	